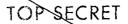
HR70-14

NPIC/R-5096/64

December 1964



TCS-10633/64

Copy. OB

6 Pages

APPROVED FOR RELEASE -HISTORICAL COLLECTION DIVISION DATE: 06-18-2012

PHOTOGRAPHIC INTERPRETATION REPORT

SOVIET MILITARY ORDER OF BATTLE KIYEV MD



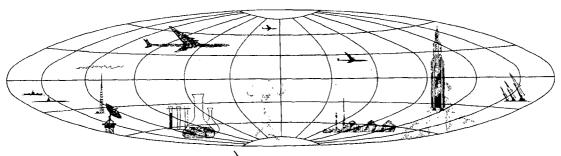


Handle Via TALENT - KEYHOLE Control Only

WARNING

This document contains classified information affecting the national security of the United States within the meaning of the espionage laws U. S. Code Title 18, Sections 793 and 794. The law prohibits its transmission or the revelation of its contents in any manner to an unauthorized person, as well as its use in any manner prejudicial to the safety or interest of the United States or for the benefit of any foreign government to the detriment of the United States. It is to be seen only by personnel especially indoctrinated and authorized to receive TALENT-KEYHOLE information. Its security must be maintained in accordance with KEYHOLE and TALENT regulations.

NATIONAL PHOTOGRAPHIC INTERPRETATION CENTER



TOP SECRET



TCS-10633/64 NPIC/R-5096/64

PREFACE

This report is one in a series on Soviet Ground Force and logistic installations being prepared for a DIA/CIA Panel. The series is being coordinated, published and disseminated by NPIC. The photographic analysis is being performed by the NPIC Photographic Analysis Group, the CIA Photographic Intelligence Division (NPIC), and the Production Center 1PIc (DIA). The photographic analysis for this particular report was performed by the NPIC Photographic Analysis Group.

In the interest of uniformity, the titles and letter designators for the facilities observed at these installations are identical with those appearing in the project requirement. When a specific facility is not observed both its title and letter designator are omitted in the report.

Titles and letter designators for the various facilities are as follows: (A) railroad service, (B) road service, (C) landing strips, (D) administrative and troop housing areas, (E) storage areas, (F) ammunition storage areas, (G) POL storage areas, (H) other buildings and facilities, (J) equipment storage/maintenance areas, (K) athletic fields, (L) small—arms firing ranges, (M) driver training areas, (N) tank/assault gun firing ranges, (P) flat trajectory firing ranges, (Q) artillery emplacements (batteries), (R) infantry or combined arms field training area or courses, (S) special training facilities, (T) unidentified facilities or tracking activity.

TCS-10633/64 NPIC/R-5096/64

PROBABLE MILITARY DEPOT

(50-04N 029-54E)

FASTOV, KIYEVSKAYA OBLAST, USSR

KIYEV MD

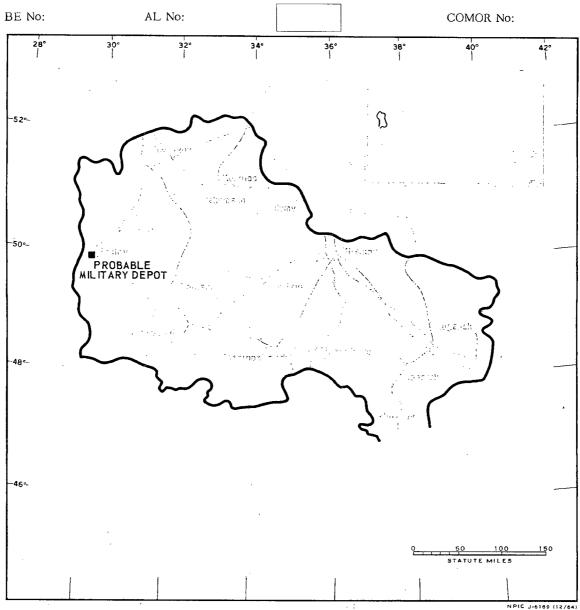


FIGURE 1. LOCATION OF PROBABLE MILITARY DEPOT.

TOP SECRET RUFF

Handle Via TALENT-KEYHOLE Control System Only

TCS-10633/64 NPIC/R-5096/64



FIGURE 2. PROBABLE MILITARY DEPOT, FASTOV, USSR, JUNE 1964.

3 -

Handle Via TALENT-KEYHOLE Control System Only

TOP SECRET RUFF



TCS-10633/64 NPIC/R-5096/64

SUMMARY

A probable military depot is located in the southwest section of Fastov (Figure 1).

The installation covers approximately 60 acres, is probably secured, and contains 2 administration buildings, 4 barracks, 6 storage buildings, 2 vehicle maintenance buildings, 3 vehicle parks, an open storage area, 2 small-arms firing ranges, a probable drill field, a

probable water tower, 2 probably buried POL tanks, and 10 support buildings (Figures 2 and 3).

The depot is covered by 7 KEYHOLE missions between June 1961 and August 1964 and appears active on all coverage. One storage building was under construction on the August 1964 coverage.

DESCRIPTION OF INSTALLATION

Railroad Service

The depot is approximately 1 kilometer (km) west of Fastov rail yards.

Road Service

The depot is served by Fastov city streets.

Administrative and Troop Housing Area

Area D contains 2 administration buildings and 4 barracks.

General Storage Area

Area E contains 6 storage and 6 support buildings, an open storage area, and a probable water tower. One storage building was under construction on August 1964 coverage.

POL Storage Area

Area G contains 2 probable buried POL tanks and one support building.

Another POL storage area with at least 3

medium and 3 small storage tanks is located approximately 2 km south of the depot.

Equipment Storage/Maintenance Areas

Area J1 contains one 180- by 60-foot vehicle maintenance building, one 200- by 90-foot vehicle park (2 rows of probable vehicles observed on June 1964 coverage), and one 400- by 60-foot vehicle park.

Area J2 contains one 180- by 75-foot probable vehicle maintenance building, one 450- by 280- foot vehicle park (4 rows of probable vehicles observed on June 1964 coverage), and 3 support buildings.

Athletic Field

Area K is a probable drill field.

Small-Arms Firing Ranges

Area L1 is a 550- by 50-foot small-arms firing range and Area L2 is a 300- by 130-foot small-arms firing range.

TOP SECRET RUFF

TCS-10633/64 NPIC/R-5096/64

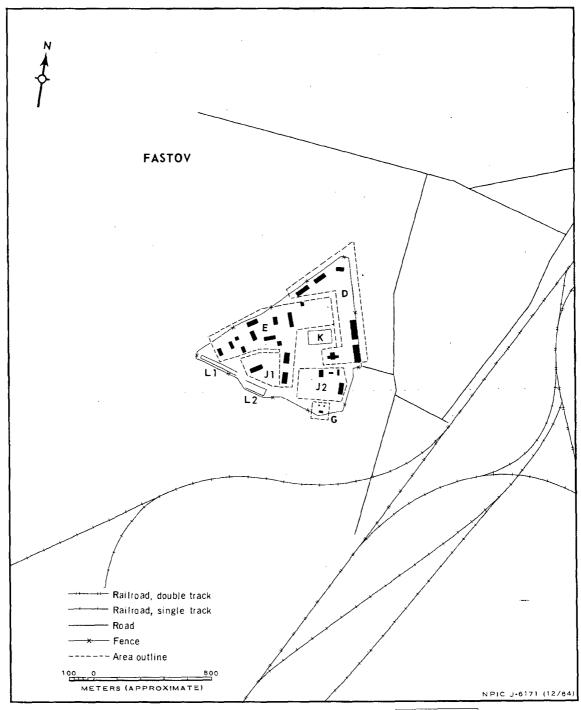


FIGURE 3. PROBABLE MILITARY DEPOT. Sketch compiled from _____ June 1964.

TOP SECRET RUFF

Handle Via TALENT-KEYHOLE Control System Only

11627/64

TCS-10633/64 NPIC/R-5096/64

REFERENCES

PHOTOGRAPHY			
MAPS OR CHARTS		 	
US Air Target Chart, Series 200, Sheet 0233-13, 3d ed, May 62 (SECRET)			
US Air Target Mosaic, Series 50, Sheet 0233-13/11MA, 1st ed, May 57 (SECRET)			
DOCUMENTS			
REQUIREMENT			
C-RR4-81,614 (partial answer)	•	 	
NPIC PROJECT			

TOR SECRET